INDIA

BIODIVERSITY CONSERVATION AND RURAL LIVELIHOOD IMPROVEMENT PROJECT

DRAFT EXECUTIVE SUMMARY

ENVIRONMENTAL AND SOCIAL ASSESSMENT AND INDIGENOUS PEOPLES DEVELOPMENT PLAN

April 2009

Executive Summary Environment and Social Assessment and Indigenous Peoples Development Plan

Table of Contents

Chapter 1: Project Background	1
Chapter 2: Baseline – Ecological and Demography	5
Chapter 3: Lessons Learnt	10
Chapter 4: Stakeholder Analysis and Consultations	12
Chapter 5: Legal and Policy Assessment	15
Chapter 6: Risks and Opportunities	24
Chapter 7: Decision making framework and Environment and Social Screen Criteria	
Chapter 8: Institutional Arrangement	50
Chapter 9: Monitoring and Evaluation	<u>58</u> 543
Chapter 10: Budget	<u>61</u> 57

Chapter 1: Project Background

- India is a mega-diverse country, one of twelve countries that collectively accounts for 60–70% of the world's biodiversity. A land of high species richness and endemism as well as of agro-biodiversity, India, with only 2.4% of the world's landmass, supports an astounding 8.1% of the world's biodiversity. Then, again, she also supports 16% of the world's human as well as 18% of the world's cattle population. In fact, an estimated 70% of India's population is dependent locally on natural ecosystems for subsistence means of livelihood, including fuel, housing, food, water, and security of health. Consequently, the country's biodiversity faces immense pressures.
- 2. Poverty, lack of sustainable alternative livelihoods and absence of financial/social incentives for resource dependent communities, along with lack of integration of biodiversity and livelihood consideration in development planning around biodiversity-rich areas, have been identified as some of the root causes of threats to biodiversity. Also accountable, in no less measure, is the inability to effectively translate and replicate lessons from diverse, innovative and successful experiences in participatory forest, natural resource and benefit-sharing programs in the country.
- 3. It is in this background of experiences and lessons learnt that the Ministry of Environment and Forests, Government of India proposes to embark on a project, namely, Biodiversity Conservation and Rural Livelihood Improvement Project (BCRLIP), at two sites of global and national biodiversity importance in the country. BCRLIP signals a paradigm shift from hitherto Protected Area (PA) conservation approaches, wherein PAs were largely managed as "islands" surrounded by other forms of land uses that were often not compatible with conservation goals and outcomes. As opposed to this approach, the current project consciously seeks to influence development and conservation in lands surrounding the PAs by promoting rural livelihoods and integrating conservation concerns, and in doing so strengthening the management and viability of core PAs. In effect, the project intends to build on past participatory conservation successes by expanding conservation efforts to the landscape level and integrating rural livelihoods with strengthened PA management.
- 4. The BCRLIP at two biodiversity-rich landscapes representing different biogeographic zones of the country is to strengthen management and viability of core protected areas. The project envisages development and conservation in lands surrounding the two high biodiversity areas by promoting rural livelihoods through participatory approaches and integrating conservation concerns in lands surrounding the core protected areas. The approach of the project supports the recommendation of the Tiger Task Force, set up by the Government of India, of 'inclusive growth' that will safeguard the Indian Wildlife: the Indian model of conservation or to create an environment so that the wildlife, forests and people can coexist (The Report of the Tiger Task Force: Joining the Dots, Government of India).
- 5. To ensure that bank investments are environmentally sound, sustainable and socially acceptable leading to improved decision making, an Environment and Social

Assessment (ESA) was carried out at the two landscape sites¹ selected for the project (i) Askote landscape in Uttarakanth and (ii) Little Rann of Katchchh/Wild Ass Landscape(LRK) in Gujarat. These two landscapes have Wildlife Sanctuaries at their core. In addition to biological and cultural diversity, each of the two landscapes has different management challenges and opportunities.

Project components

6. *Overview:* The Project supports three complementary components that are aimed at strengthening conservation and improving rural livelihoods across two globally and nationally important landscapes and its replication elsewhere in the country. These two landscapes collectively include 2 Protected Areas. In addition to biological and cultural diversity, each landscape has different management challenges and opportunities. The landscape sites will receive different levels of investments based on their needs and ability to meet readiness filters (management capacity, planning, fiduciary, safeguards).

The project will be implemented in a phased manner initially at two landscape sites in different bio-geographic zones of the country². Whereas, Phase I will focus on knowledge development, management and testing of conservation approaches, Phase II will support a broader national capacity building program and support for further testing and demonstration of landscape conservation approach. During the second phase the learning would be replicated in two to three³ additional landscapes (to be selected later).

7. Component One: Building Tools and Techniques for Improving Conservation Outcomes in Demonstration Landscapes: This component will focus on developing, testing and refining tools, knowledge and skills for improving biodiversity conservation outcomes in two demonstration landscapes through the development and application of the following tools and methodologies: (i) participatory and ecologically sustainable mapping of landscapes and eco-sensitive areas; (ii) decision making framework for mainstreaming conservation outcomes within the landscapes; (iii) participatory conservation management planning framework for conservation areas and biological corridors; (iv) participatory mechanisms for settlement of rights of forest dwellers and ensuring sustainable resource use, (v) restorative strategies for improving conservation outcomes in production areas (e.g. forestry, livestock, agricultural plantations, etc); (vi) participatory planning approaches for integrating rural livelihood interventions in critical hotspots and intervening biological corridors; (vii) models for valuation of ecosystem services in conservation landscapes; and (viii) participatory monitoring and evaluation frameworks for conservation landscapes. In

¹ Environmental and Social Assessment was carried out at the twolandscape sites.

² The sites were selected by Government of India from state proposals (invited on demand responsive basis) using the following criteria: biodiversity values (e.g., biological representativeness, uniqueness, species richness, ecosystem value and functions, etc.), socio-economic values (e.g., economic value, socio-cultural value, scientific value, etc.) and management feasibility (e.g., protection status, level of threats, size and ecological vulnerability, management capacity and commitment to conservation, and new models of participatory natural resource management of state governments and local communities, etc.).

³ Two sites with support from the GEF/World Bank funds and one site without non-project assistance

this component, the project will support mapping, stakeholder workshops, technical assistance, boundary surveys, outreach and interpretation, demonstrative habitat improvement works, training and study visits, equipment, vehicles to support conservation areas management.

8. Component Two: Strengthening Skills and Capacity for Replication and Scalingup of Landscape Conservation Approaches: This component will have three subcomponents. Sub-Component (A) will support documentation, dissemination and skills transfer of successful conservation tools and methodologies emerging from Component 1 as well as other successful past conservation initiatives. This will be achieved through the development of selected sites⁴as field learning centers for providing hands-on training, supporting documentation and dissemination of best practices, supporting policy and legal studies relating to conservation and resource use and supporting development of participatory monitoring and evaluation models for conservation. Sub-Components (B) and (C) will be implemented as part of Phase II and would be contingent on the achievement of certain readiness filters⁵. Sub-Component (B) will support a broader national capacity effort for further testing, replication and promotion of participatory landscape conservation approaches more broadly in India from Year 3 onwards based on identified capacity needs in the first two years of the project. It would be defined in more detail during the implementation of the project, and would likely include support for national institutional capacity development (located in a suitable institution) and staff and stakeholder training on experiences and learning emanating from Component 1 as well as other participatory programs. Sub-component (C) will support further testing and scaling up of conservation approaches to three additional landscapes from Year 3 onwards, building on, and expanding on experiences from the initial two demonstration sites. These sites would be selected when there is better understanding of gaps and opportunities for new learning and experiences in conservation following implementation in the initial two demonstration landscape sites. Bank support would be made available to two sites and one site would be supported through the Government budgetary support.

Component Three: Improving Coordination for Management and Promotion of Cost Effective Approaches for Landscape Conservation: This component will support the overall strengthening of coordination mechanisms for landscape conservation. Activities to be financed include: establishment of MIS and GIS systems for project and landscape monitoring, impact evaluation, limited operational and technical support to assist the National Tiger Conservation Authority (NTCA) coordinate and administer the implementation of project activities and facilitate its replication elsewhere in India. It will facilitate efforts to ensure convergence of existing and potential funding sources for conservation and support the preparation of phase II of the project (national capacity

⁴ Periyar Learning Center in Kerala, Kalakad Learning Center in Tamil Nadu and Gir Learning Center in Gujarat

⁵ Project filters include: successful piloting and development of tools and methodologies for resource mapping, participatory planning, management of conflict, etc in the two demonstation sites, institutional and skills needs assessment for promoting conservation approaches, implementation of social and environmental safeguards, establishment of financial management and procurement systems and implementation of transparency and accountability action plans, and readiness of new sites in terms of financial, institutional and safeguard compliance.

building and additional landscape sites). It will also support capacity needs assessment for promotion and mainstreaming biodiversity in landscape conservation approaches.

Chapter 2: Baseline – Ecological and Demography

1. The project shall focus on two sites (at the landscape scale) of global and national biodiversity importance in India. These 'landscapes' ranging in area from around 4463 (Askote) to 6979 (Little Runn of Kutchh) sq km are surrounded by land uses (called 'production areas') which are as varied as non-PA forests, revenue lands, private holdings and human habitations. Each of these forms a viable ecological, socio-economic and administrative unit. Table 1 provides background information about the two sites.

Table 1 - Project sites at a glance

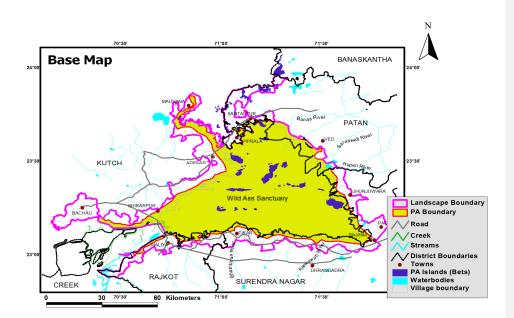
S.No.	Land-scape	State	Area (sq	Administrative Units (no.)		Villages in the LS		Human presence in the LS		
			km)	PA	FD	Dist	Total Villages	Target Villages*	Total HH	Target HH *
2	Askote	Uttarakhand	4463	1	1	1	129	85	14010	5757
5	Little Runn of Kutchh	Gujarat	6979	1	8	5	108	75	52634	32790
	TOTAL		11442	2	9	6	237	160	66644	73594

PA=Protected Area, FD=Forest Division, HH=Households.

* Indicative List. These require firming up in the first year of project implementation by the project executants.

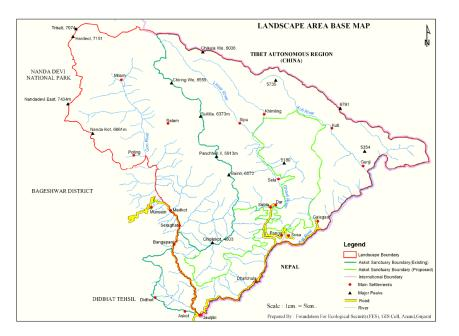
2. Physical and Ecological diversity

- (a) Little Rann of Kachchh (LRK) Landscape: Situated close to the Gulf of Kachchh in the Saurashtra region of the State of Gujarat, the Little Rann of Kachchh (LRK) is a unique landscape comprising saline mudflat and marshes, which in monsoon gets transformed into a very large seasonal wetland proving a haven for the migrant avifaunal and invertebrate diversity. The Rann is the only stronghold for the endangered wild equid subspecies *Equus hemionus khur* in Asia. During the monsoon the seasonal wetland charged by freshwater inflow and ingress of seawater teems with plant and animal life. It becomes a major marine nursery for the famous endemic "Kachchh Prawn" and a feeding ground for numerous fish and invertebrate species. This large saline mudflat has been the traditional breeding ground for the lesser flamingo since 1893. It lies in the migratory route of a large number of bird species and draws a host of waterfowl and demoiselle and common cranes.
- (i) The total landscape area is 6979 sq km of which the LRK Wild Ass Sanctuary encompassing the whole Rann, the inward slopes of the fringe, all 'bets' and some length of the feeder creek is 4953 sq km.
- (ii) The landscape of Rann carries five major habitats. These are, a) Rann fringe, the elevated rim that carries thorn-scrub forest and human habitations; b) *Bets* or islands that do not get inundated and also carry thorn-scrub; c) Riverine tracts along the ingress of the inflowing rivers and d) Water bodies and barren mudflats.



- (iii) The landscape covers 108 villages in Kachchh, Rajkot, Surendranagar, Patan and Banaskantha districts. The total population is about 2.71 lakh of which 5.7% are Scheduled Tribes; 8.7% Scheduled Castes and the rest belong to others.
- (b) Askot Landscape: lies between the Longitudes 80°10'0"E and 81°0'0"E, and Latitudes 30°35'0"N and 29°35'0"N, at the tri junction of the borders of Nepal, India and Tibet (China). The northern boundary of the Landscape faces NNE and extends in a straight line above Nabhidang near Lipu Lekh and goes west to the head of the Lissar Yangti river in the Darma basin. The high passes of Lowe Dhura, Nuwe Dhura and Lampiya Dhura fall within this northern boundary. The Eastern boundary is formed by the true right bank of the Kali River, from Nabhidang to Jauljibi along the Indo-Nepal boundary, moving in a south-westerly direction. The Western boundary runs along the Gori River on the true left bank, from Jauljibi, till it crosses the Ralam Gadh and follows the ridge to Harsling peak. Thereon it follows the ridge further past Burjikang Dhura, to include all of the Ralam basin, and goes along the ridgeline till it meets the Bhamba Dhura peak, and follows it further along the boundary of the Askot WLS to Kalgangdhura and on till it meets the Tibet border again at the head of the Lissar basin.
- (i) Situated in the north-eastern part of the newly created state of Uttarakhand, the landscape lies wholly within the district of Pithoragarh. It borders China (Tibet) in the north and Nepal in the east. The landscape is physiographically a mix of lower mid and higher Himalayas and is a catchment for the river Kali, which defines the international border between India and Nepal. Rivers Kuti, Dhauli and Gori are the three main tributaries of river Kali that lie in the landscape. Bio-regionally it is an outstanding site for endemism and regionally important site for species richness and biological distinctiveness. A wide altitudinal variation supports over 2300 plant

species, 29 species of mammals and 225 bird species including three critically endangered bird species (Satyr Tragopan, Monal Pheasant and Cheer Pheasant). It is also a high diversity site for orchids, containing over 47% of the North Western Himalayan Orchid Flora. A scheduled tribe community called Bhotia predominantly inhabits the landscape while Ban Rajis have been classified as a "primitive tribe" of the area.



- (ii) Askot Wildlife Sanctuary is currently under the process of re-notification. Accordingly while it is proposed that the total area of the sanctuary would remain unchanged, its boundaries would get revised to exclude all human habitations. The landscape area will also be increased to include some areas that are closer to the Nanda Devi biosphere reserve to the west.
- (iii) There are 129 inhabited revenue villages with 14,010 households. The scheduled castes constitute 17.01%; tribal 16.28% and 318 people, Banraji belong to the 'Primitive Tribe'. In three river basins the trans-humant population Shaukha and the Rang Bhotia, inhabit 27 villages for six to seven months from late April to October.

Livelihood strategy – In most of the sites there is high percentage of Scheduled Tribe and Scheduled caste and is dependent on the natural resources, agriculture, non-timber produce, etc. The livelihood at all the sites is closely linked to the available resources. Table 2 outlines the prevailing livelihood strategies and the role of women in these landscapes. The available data in the site reports suggests:

- (c) Askot Of the total number of settlements within the landscape approximately 10.85% of the villages lie in the sub-tropical altitudes, 50.39% in the Warm Temperate zone, 17.05% in the Cold Temperate zone, 5.43% in the Sub-alpine zone and 16.28% in the Alpine zone. Village Forest covers about 46.5% of the land area in alpine and sub-alpine areas, Civil and Soyam Revenue land about 45.2%, Reserve Forests 5.9%, and Agriculture land 2.3% of the landscape. The land holding is 0.15 hectares, which is roughly equivalent to the average in the rest of the state. The marginal farmers are heavily dependent on forests and alpine grasslands, for animal husbandry and for extractive use.
- (d) LRK The livelihood of the people is highly dependent on the resources of the sanctuary i.e. salt farming on the dry Ranns and its underground brine; seasonal brackish water prawn fisheries in the flooded parts of the Rann; livestock grazing in the bets and fringe areas. Subsistence rain fed farming and wage labour are other sources of income.

Site	Community	Livelihood strategy	Settlements	Role of Women
Askote	Ban Raji (primitive	Ban Raji (primitive tribe) – gatherers, fishing,	129 villages. De-	Collection of fuel wood and
	Tribe) Rang, Byans,	agriculture labor, degraded land allocated on	notification of	grass from forest and
	Bhotia & Barpattia,	steep slopes.	part of the	marketing, livestock
	Shilpkars & Thakur	Other tribes, SCs and thakurs - subsistence	sanctuary is on-	management,
		agriculture, livestock rearing – sheep,	going. Settlement	
		pashmina goat, cows and buffaloes, yak and	process has not	
		mules; herb cultivation in Byans, darma and	been completed	
		Gori basins, bee keeping and religious tourism	_	
LRK	Koli	Salt and charcoal making, agriculture labors,	Out of 108	Collection of fuel wood,
LIXIX	Kon	fishing, labor, sea faring, charcoal making,		
		agriculture, migration	inside the	
		Mainly agriculture, also services, business		chores.
		manufacturing,	sanctuary.	
	Patel	Agriculture, services		
	1 diei	Pastoralists with smaller animals, dairying,		
	Darbar	agriculture, trucking, labor, salt loading		
	Maldhari	services, labor, agriculture, trading, salt farming		
	Waldhall	and labor		
	Schedule Caste	Agriculture, trading, business and Miyanas in		
	Selieude Custe	fishing and related trades, salt making		
	Muslim	Traders, merchants- manufacturing, run		
		panjrapole		
	Jain	Services, agriculture		
	Brahmin			

Table 2: Community and livelihood strategy

Chapter 3: Lessons Learnt

- 1. Lessons emerged from previous experiences of implementing community-centric conservation-oriented projects, namely, India Eco-Development Project (IEDP), Joint Forest Management (JFM), Tamil Nadu Afforestation Program (TAP), Forestry Research Education and Extension Project (FREEP) that have been implemented in some parts of the country, which are relevant for the implementation of BCRLIP in reaching its goals of biodiversity conservation and livelihood improvement.
- 2. The major lessons learned from previous projects can be summarized as follows:
- (i) Participatory approaches towards conservation, if implemented properly, are effective in improving biodiversity status and peoples' livelihoods. However, more often than not, interventions under eco-development projects have failed to link the livelihood development aspects with conservation. Instead of eliciting a sense of reciprocal commitment towards conservation, this has led to a widespread perception of these projects as rural development projects or just another government handout. Subsequently, when the funds run out or are not distributed equitably, there is an inevitable sense of disenchantment with "these Tiger Projects".
- (ii) Integration of traditional ecological knowledge systems with scientific principles and adaptive management approaches should be the method to follow in project interventions. Without these, achieving biodiversity conservation outcomes is not possible.
- (iii) Definition of environmental conservation outcomes that the project interventions are meant to achieve is extremely important and should be done in the planning phase. This would help the project implementing agencies and participants understand what the environmental benefits of project implementation should be.
- (iv) Linked to the definition of outcomes is the setting up of monitoring and evaluation systems for evaluating whether the interventions have succeeded. This involves collecting baseline data and developing environmental indicators for project success which are specific to the site-level and the planned intervention. NGOs, local communities and academic institutions should be involved in the monitoring process.
- (v) Consolidation and clear demarcation of PA and RF boundaries are important for smooth functioning of the project and to avoid future conflict situations. This should be done prior to the implementation of planned interventions.
- (vi) Careful site selection is extremely important and should be done based on thorough information about environmental factors such as topography, soil, drainage patterns and vegetation type, preferably using a GIS or some spatial information or mapping technique. Haphazard site selection will undermine project goals.

- (vii) Sustaining project institutions and positive impacts after the project term has been a major challenge across the board. Steps to ensure sustainability of efforts after the project period should be built into the planning and implementation phase. The absence of mechanisms to sustain project efforts can lead to a situation of disillusionment on the part of local communities.
- (viii) With regard to project implementation, building capacity within implementing agencies before conducting interventions is critical. Often what has happened with eco-development projects in the past is that capacity is built as project interventions are underway. This can and should be avoided as it is not an efficient use of project resources and hinders success. Capacity building should be done during the planning phase and should take place over at least 2 years and should include pilot projects.
- (ix) With regard to project administration, it has been observed in some sites that a sudden large inflow of funds can lead to high levels of corruption within implementing agencies, which in turn has had very destructive environmental impacts. Mechanisms must be put in place to avoid this in future. Funding should be proportioned to scale of the intervention and tied to achievement of outcomes.
- (x) Project funding procedures should also be streamlined and additional levels of bureaucracy avoided. In previous projects, delay in release of funds has been a major impediment to project success and has led to disillusionment at the Forest Department-Local Community interface.

Chapter 4: Stakeholder Analysis and Consultations

3. Extensive consultations were held with all key stakeholders as part of project preparation consultancy and during the Environmental and Social Assessment study. Particularly in view of the presence of tribal groups in the project areas, the assessments attempted to specially capture their views. The analysis of the consultations (village level and landscape level at each site, one state level for each site and one national level) included in the site specific reports suggests that the project is likely to increase collaboration with the local people in sustaining biodiversity conservation while improving their livelihood prospects. The project provides an opportunity to address some of the concerns and issues raised by the communities and other stakeholders. However, some of the concerns related to infrastructure development and investment in social sector are beyond the scope of the project. Table 3 presents an analysis of stakeholder consultations at the two landscape sites.

Site	Stakeholder	Characteristic/interest	Willingness/Incentive
Askot	Forest Department	Managerial jurisdiction over Askot Sanctuary. Attempting to establish control over Van Panchayats (VPs) through new state rules (2001/2005) and Civil/Soyam lands through Supreme Court interlocutory orders. As State/local bureaucratic wing of the nodal ministry (MoEF), the chief local implementing actor of BCRLIP.	Incapacitated, in terms of personnel, to manage Reserve Forests and the Sanctuary. Historical disengagement (in participative-restorative sense) with VPs. Professed incapacities to monitor or implement livelihood and environmental schemes in landscape. Requires percentage of project funds to facilitate official conservation
	NGO	15 year work experience with villages, namely in the Gori basin, over livelihood and conservation issues. Enjoys popular goodwill. Good insights over popular aspirations, organizational issues faced by VPs and related conflicts. Possess capacities in ecological assessment of rivers and fish, herb studies (species listing), birds (listing and correlating of birds, e.g. pheasants, to habitats), and grazing ecologies.	mandate. Willing to monitor social and ecological studies and schemes in the landscape. Unwillingness to be part of implementation.
	Community	Four-fold Scheduled Tribe population, dominated by the Bhutias. Bhutias are the economic and political elite. Scheduled Castes express distrust towards Bhutias. Ban Rajis classified "primitive", most vulnerable. Seasonal	Generally welcome the BCRLIP for its potential development scope. But besides a few villages, the majority express hesitancy in collaborating with the Forest Department or its JFM initiatives.

Table 3: Stakeholder Analysis

Site	Stakeholder	Characteristic/interest	Willingness/Incentive
		migration continues as a cultural and economic strategy albeit in decreased proportions. Employment oriented migration to plains still nascent due to scant job opportunities. Most villages in conflict with the Forest Department over access to and control of VPs. Inter- village conflicts over VP resources prevail.	
LRK	Forest Department	Not sufficient staff. Inadequate skills to implement project components. Negative public image in few	Presents a conservation focus. Believe in a strict enforcement of Sanctuary rules. Agreeable to building partnership with local communities. Claim that frontline staff lack the capacity to monitor or implement project.
	Community	Stark class divisions. Patels most powerful with large land holdings. Majority have marginal landholdings, primarily rain fed. Dry land crops cultivated. Literacy levels vary from moderate to low. Pastoral communities have higher literacy levels. Extremely low levels of literacy among <i>Agariya</i> . Migration continues for 6 months of the year. Pastoral communities experience increasing sedentarisation. Also provide semi-skilled labour. <i>Agariyas</i> most vulnerable. Engaged 6 months in salt farming. Engaged rest of the year in labour, fishing, etc.	Suggest that the participation framework needs to be evolved during consultation with the Gram Sabhas. Skeptical of the project being able to offer any substantial alternative livelihood option to agriculture. Pastoral communities also skeptical. Claim that the FD has no baselines on livestock to assess and intervene. Suggested interventions seem largely to focus on fencing agricultural lands to protect from wild ass depredation; would participate depending on what and how benefits flow to the communities. <i>Agariyas</i> have strong feelings regarding the curtailment of access due to sanctuary declaration and are willing to participate in wild ass conservation as long as they are allowed to farm salt.
	NGOs	Strong presence in the landscape. Good mobilization skills in enlisting community participation. On the basis of work, they have established their credibility, dealing with issues like NRM, education, governance, etc.	Willing to partner with the Forest Department to address issues of conservation and livelihoods. Setu is willing to develop capacities of communities on varied aspects besides strengthening systems of information dissemination.

The common issues that surfaced in the consultations across the landscapes were:

(i) Rights of people not settled although protected areas were notified;

(ii) stringent provisions of Wildlife Protection Act of 1972 limits livelihood options of those who live within protected areas;

(iii) Man-animal conflict;

(iv) No compensation for livestock losses;

(v) Need for greater livelihood options;

(vi) Poaching, hunting;

(vii) Disruption of land use;

(viii) Declining agriculture production resulting in livelihood insecurity;

(ix) Remoteness of villages leading to their marginalization;

(x) Migration;

(xi) High illiteracy and poverty, lack of development;

(xii) Lack of health and education services; and

(xiii) Declining traditional wool crafts due to poor marketing and promotion;

(xiv) Ignorance about various agricultural and other government schemes;

(xv) Lack of non-land based income options; and

(xvi)Lack of roads and high transportation costs.

Chapter 5: Legal and Policy Assessment

- 1. Legal and Policy Framework: Though the Central Acts are applicable to the two sites, the two participating states also have their own legal and regulatory frameworks which have wider implication on the rights enjoyed by the community within the sanctuary/protected area and in the reserved forest within the landscape and on their livelihood (see table 3). The implementation of the project would be in consistency with the existing legal and regulatory mechanisms. It has to comply with the provisions of several Indian laws/policies and World Bank's safeguard policies. The safeguard policies of the World Bank which are triggered include Environmental Assessment (BP/OP 4.01), Forestry (OP 4.36), Pest Management (OP 4.09), and Indigenous Peoples (OD 4.20). Depending on the activities supported under the project, additional safeguards policies may be triggered at a later stage, if necessary,.
- (a) The Schedule Tribes and other Forest Dwellers Act, (ST & FD) 2006 and its rules and regulations notified in January 2008, provides an enabling environment to address conflicts related to rights, tenure, decentralized resource management and lays down responsibilities to protect and conserve biodiversity, ecological sensitive areas, wildlife and to prohibit activities that adversely affect conservation efforts. Broadly the project may consider two pronged approach to support activities to achieve its development objective, which are (a) implement existing provisions under laws/policies that are not in conflict with the interest of the community; and (b) policy level initiatives on settlement of rights to land, usufruct rights, develop progressive incentive systems, opportunities to de-regulate the regime to support NTFP livelihood based activities and for grazing purpose.

Table 4 presents an analysis of the legal and policy framework that could apply to the project in the two selected landscape sites and also presents recommendations to address some of the gaps identified through this analysis.

Site	Legal and Policy Framework	Practices	Recommendations
Askot	Sanctuary notification – restricts access and use of	Settlement of land and usufruct rights has not	The ambiguities
	resources.	been carried out.	due various laws,
	Van Panchayat Forest Rules 1976, 2001 & 2005 - FD	Settlement of usurfruct rights not been carried	rules and
	prepares 'Composite management Plan" for 5 yrs and	out; villages do not have Village Panchayat and	regulations needs to
	Pancahayt responsible to prepare micro-plans which is	traditional institution (van Panchayat) to be	be clarified to
	sanctioned by the DFO, Van Panchayat to prepare Annual	dismantled and will increase conflicts, FD's	support livelihood
	Implementation Plan, land use can be changed for	control	based on natural
	commercials purposes, members of van-panchayat to be re-		resource base;
	constituted under the Panchayat as a 'management		implementation of
	committee'.		government's order
	Village Forest Joint Management Rules 1997- three tier	Dis-incetive procedures exist to promote	to allot village
	JFM committees to be formed, forest department and JFM	conservation and livelihood.	forest land to all
	responsible for management of village forest, befits to the		panchayats for fuel
	community is 50% from the sale of produce subject to a		and fodder
	maximum of Rs 50,000 after deducting cost.		requirements;
	Uttaranchal Tendu Patta (Vyapar Viniyaman) Adhiniyam	Restricts scope to improve livelihood which is	implementation of
	1972, Uttaranchal Resins and other Forest Produce	based on such resources	provisions of land
	(Regulation of Trade) Act, 1976 - provisions to restrict		for grazing purpose.
	sale, purchase and transport of the produce; state		Policy level
	government is the grower on RF and PF and gaon sabha		initiatives – action
	and tenure holder on whose land the product is grown.		plan to implement
	Uttaranchal Transit of Timber & other Forest Produce	Ambiguity in settlement of usurfurct rights.	ST&FD Act, de-
	Rules, 1978 (enacted under the Indian forest Act) –		regulation of NTFP
	regulates transit of timber and other forest produce; no		to promote market
	transit required for forest produce for consumption if		intervention to
	recognized as a right in record of rights under the Act		address livelihood,
	Uttaranchal Private Forests act, 1948 – promotes	Regulation of such land may lead to resistance	limiting role of FD
	conservation of forest on such land; forest department	and conflicts.	for technical

Table 4: Features and implication of Legal and Policy Framework

Site	Legal and Policy Framework	Practices	Recommendations
	 exercises control by approval of working plans, restricts rights to cut, collect or remove timber for domestic or agricultural use; in public interest, ownership can be transferred to state government after settlements of claims. Rules and Regulation of Grazing Cattle in the Land management Circle, 1954 – Forest department to earmark land in each circle in accordance with the working paper for grazing, permit grass cutting lopping and cutting of trees. 	Unclear whether land is allocated for grazing purpose	guidance, improve incentive regime on management of village forest by JFM/Van Panchayat.
	Uttaranachal Bhoomi Evam Jal Sanrakshan Adhiniyam, 1963 – Bhoomi Sanrakshan Adhikari to prepare soil and water conservation plan	Land Management Committee may have been set-up under the Panchayat Act to address land based livelihood interventions.	
LRK	Wild Life (Protection) Act 1978 – the Wild Ass Sanctuary was formed in 1973 before the adoption of the WLPA and additional land declared as Wild Life Sanctuary. Access to resources for domestic use is permitted. Levy fee on use of water	In legal terms there are two separate sanctuaries but from operational perspective it is considered as one. Settlement of rights has not been completed.	Rolesandresponsibilitiesofmultiple institutionsat governmentandvillagelevelrequire
	Bombay Land Revenue, Code 1879 and Gujarat Land Reforms Act, 1951 for revenue land within the LS – provision to set aside land for free pasture, forest reserve, public purpose. Rights on trees, bush, jungle and natural product reserved under the Act vests with the state. Record of Rights to be maintained in each village Gujarat Land Revenue Rules, 1972 – administrator regulates use of pasture land, issue pass and levy grazing fee, empowered to make grants of timber upto Rs 500, revenue department regulates salt extraction, grants leases	Unclear whether land has been allotted for grazing purpose. Heavily regulated regime for pasture and tree, etc on private land creates an environment for conflicts. Administration has stopped issuing license for salt farming. Lack of clarity in FD's role in promoting salt farming.	provisions for grazing. Policy intervention – Deregulation of NTFP for
	Coastal regulation Zone Notification, 1991 – regulates activities that are permitted or not within the classified zones	Lack of clarity on the on the impact this regulation has in the landscape area.	promoting marketing linkages to improve

Site	Legal and Policy Framework	Practices	Recommendations
	Indian Forest Act, 1927 – regulatory provisions in reserved	Unclear on the benefit sharing arrangements	livelihood; review
	forest where Joint Forest management (JFM) is applicable,	between JFM and the forest Department.	JFM's policy for an
	regulates transit of NTFP, assigns rights over RF and PF to	JFMs to be constituted at village level	equitable benefit –
	village community, registered society.		sharing
	State level working group constituted for JFM schemes -		arrangements of all
	develop guidelines, define administrative and financial		stakeholders; action
	tasks and review program		plan to implement
	Wildlife (protection) Act, 2002 - constituted a board to	Lack of clarity on the effectiveness of the Boar	the provisions of
	advice government on policy issues for conservation of	to deal with conflicts and promote conservation.	the ST&FD Act;
	wildlife and on relationship between forest dependents and		
	wildlife.		
	State Biodiversity Act, 2002 – Gujarat Bio-diversity Board		
	has been created to advise state government on Central	Panchayats, however its functioning is not	
	Government's guidelines on conservation, sustainable use	clear.	
	and equitable sharing of biological resources, regulates		
	commercial utilization of biological resources and		
	establishment of Bio Diversity Management Committee at		
	Panchayat level		
	Fisheries Act 2003 and Rules – regulates inland and	It has an impact on bio-diversity conservation	
	maritime fishing	and livelihood dependent on fishing in the	
		sanctuary and landscape area	

- 2. Adverse impacts on people –access to resources and relocation: There is a mix of categories of land in the landscape or the project area i.e. WLS, reserved and protected forest and private land. The data and analysis in the reports reveals extensive human pressure of grazing, resource use, and government institutions (other than forest department) are dependent on all categories of land or the resource.
- (a) Access to resources: As described in the above section on legal and policy framework section, it is clear that there are various rules and practices that govern access to resources as a right or concession in WLS/ RF. Moreover, with the recent legislation –Scheduled Tribe and Forest Dwellers Act provides scope to settle rights of the community. As part of the project scope opportunities will be explored to engage at policy level and develop an action plan to address the rights, benefit sharing arrangements and strengthen institutional mechanisms that are based on the principles of equity and inclusion.

Relocation: The project does not envisage any relocation of people or villages.

(b) **Environment Acts and World Bank safeguard policies** exist pertaining to the Forest sector as well as safeguarding the physical and social environment. The implementation of the project should be in consistency with the existing legal and regulatory mechanisms, as described below in Table 5:

Table 5: Relevancy of various Acts and Policies (including World Bank Safegua	rd
Policies) to the project	

Act/Policy	Relevance to the Project	Implication	Remarks
Water	The project is not likely to support any	Not	No action required
(Prevention &	activity that entails discharging of	applicable	
Control of	effluents or sewage, untreated or		
Pollution) Act,	otherwise, into the streams or other water		
1974	bodies and, therefore, will not be affected		
	by the provisions of this Act.		
National level ad	cts and their implications		
Air (Prevention	The project is unlikely to support any	Not	No action required
and	activity that may lead to air pollution and,	applicable	
Control of	therefore, the provisions of this Act will		
Pollution) Act,	not apply.		
1981			
Environment	The project is not likely to support large	Not	No action required
(Protection)	civil projects or entail any activity that has	applicable	
Act, 1986 and	a negative bearing on the environment,		
EIA	hence the provisions of this Act will not be		
Notification,	applicable.		
1994			
Wildlife	The project extends to PA and relevant	Applicable	The project would comply with all
(Protection)	clearances under the Wildlife Protection		provisions of the Act. There is a
Act, 1972	Act (1972) will be needed.		provision for building new and/or
			revising existing management plans
			to undertake proposed habitat

Act/Policy	Relevance to the Project	Implication	Remarks
			improvement works. Livelihood activities depending on forest resources would be organized and the project will result in substantial reduction in unsustainable and rampant collection of NTFP.
Forest (Conservation) Act, 1980	Any non-forest activity undertaken on forestland with the objective of providing benefits to individuals, communities, villages, Panchayats will require clearance under the Forest Conservation Act (1980). GOI has recently issued guidelines (F. No. 11- 9/98-FC dated 03 January 2005) for diversion of forestland for non-forest purposes under the Forest (Conservation) Act, 1980 – General Approval under Section 2 of Forest (Conservation) Act, 1980 for diversion of forest land to Government Departments for certain developmental activities.	Applicable	The project would comply with all provisions of the Act. The project does not envisage undertaking non- forest activities on forestlands, particularly building any rural civil infrastructure. Likely livelihood support activities that benefits individuals, communities etc would largely confine to private or community owned lands. The project design provides for preparation of village level microplans to ensure that proposed activities are located on lands with clear ownership titles and do not require
	feguard Policies and their implications		
Environmental Assessment (BP/OP 4.01)	Activities like prevention of soil erosion, reducing run off, promoting proper water resources management, development of arable and non-arable lands, restoration of pastures etc will be undertaken. It could also undertake construction, repair, rehabilitation, reconstruction and upgrading (where necessary) of damaged or new water harvesting structures, etc. These would be of minor nature and when located in forests would contribute to habitat improvement and/or improved farm productivity when located on private/community lands.	Triggered	Activities proposed would help improve environmental conditions. However, an environmental assessment has been carried out with a mitigation plan to contain any adverse impact of project activities during the implementation phase. Besides a negative list of projects has been developed that would not be supported under the project.
Forestry (OP 4.36)	Activities have the potential to impact significantly upon forest areas. The forestry component proposed in the project promotes activities that enhance biological outcomes in existing forestry operations to enhance environmental contribution of forest areas and encourage benefit sharing of forest products with	Triggered	Project design incorporates exhaustive screening criteria to identify and reject sub-projects that could have adverse impacts on forest areas. Supported activities are likely to enhance biodiversity and ecosystem functionality. The activities supported will result in reduced pressure on forests due to

Act/Policy	Relevance to the Project	Implication	Remarks
	local communities. Logging operations are not part of the activities.		forest-linked livelihoods by promoting alternative and socially acceptable livelihoods and/or
			building efficiency and sustainability in forest-linked livelihoods.
Pest Management (OP 4.09)	Application of pesticides is envisaged under the project to combat various pests. The project may affect pest management in a way that harm could be done (improper handling of pesticides)	Triggered	The project would not finance procurement of any banned or significant pesticides. Further, to prevent any adverse impacts by use of pesticides, an IPM strategy is under development.
Tribal Groups (OP 4.10)	There are indigenous peoples (tribal people in Indian context) in the project area and potential adverse impacts on indigenous peoples are anticipated. Indigenous peoples are among the intended beneficiaries.	Triggered	Social assessment highlights the challenges around livelihood, conflicts and conservation at the project sites which are predominantly inhabited by the tribals. The project design and the indigenous development plan provide a broad framework to collaborate with communities to prepare their village conservation and livelihood plans to achieve the outcomes including minimizing conflicts. Specific measures to ensure free, prior informed consent and participation of tribal groups include:

Act/Policy	Relevance to the Project	Implication	Remarks
			up activities to ensure
Natural Habitat (OP 4.04)	any activity that would entail significant conversion, loss or degradation of natural habitats (directly or indirectly).	Not Triggered	Project design incorporates exhaustive screening criteria to identify and reject sub-projects that could have adverse impacts on natural areas. The project is not supporting any large-scale civil infrastructure development that could negatively impact natural habitats.
Involuntary Resettlement (OP 4.12)	There is no land acquisition in specific subproject areas proposed under the project and the project does not involve any involuntary resettlement.	Not Triggered	However, it should be noted that the communities are already living with resource use restrictions imposed under current national laws. These laws have been implemented with varying degrees of effectiveness. The project will support community based regulated use of resources so that it results in a win-win situation for the community and biodiversity
Cultural Properties (OPN11.03)	There is no risk of project activities damaging cultural property.	Not triggered	No Action required
Safety of Dams (OP/BP 4.37)	Small dams (lower than 15 m height) include farm ponds, local silt retention dams, and low embankment tanks etc for whom generic dam safety measures designed by qualified engineers are usually adequate. No big dam is located in the project area and the project also does not envisage construction of a new large dam.	Not triggered	No Action required
Projects in Disputed Areas (OP/BP/GP 7.60)	None of the project sites are located within internationally disputed areas.	Not Triggered	No Action required
Projects on International Waterways (OP/BP/GP 7.50)	There are international waterways in the project area. In Askote (Uttarakhand), river Kali forms the international boundary between the WLS (India) and Nepal.	Not Triggered	The project is not financing any activity that this policy applies to. Further, project activities are not going to adversely change the quality or quantity of water flows to other riparians; and will not be adversely affected by other

Act/Policy	Relevance to the Project	Implication	Remarks
			riparians' possible water use. The
			screening criteria for sub-project
			selection has been designed to
			ensure this.

(c) **Right to Information Act and need for a Legal Literacy Campaign**: Meaningful involvement of people requires better and timely access to information, which at times is denied or withheld. The Right to Information Act, could ensure timely access to information regarding project activities. This will pave the way to more transparent working. In accordance with the Act, necessary information will need to be put in public domain. In addition, information may be displayed on the notice boards kept outside Range/DFO/Panchayat Office. Detailed work plans, financial outlays, expenditure incurred, etc will be displayed. School walls could be used for writing the necessary information in villages. Since a large number of Acts/Rules etc are prevalent in the context of the project, it would be useful to implement a legal literacy campaign for various stakeholders.

Chapter 6: Risks, Opportunities a<u>mn</u>d Anticipated Project ImapetsImpacts

- 1. The shift from WLS centric to landscape as the project area for intervention opens up the space to align with other state institutions, developmental agencies and Non-government agencies. Recognition of rights of the forest dwellers and their responsibilities towards conservation, clearly defined under the Scheduled Tribe and Forest Dwellers Act, offers an opportunity to address the on-going conflicts over natural resources. In fact, the report of the Tiger Task Force recognizes that the poorest districts, designated as under Schedule V are also the prime tiger districts. It further adds that communities not necessarily tribals who live around are equally impoverished. The project has risks which can be turned into opportunities by way of the design of the project. The component on livelihood provides the prospect to enhance the productivity of the available resources. Supported by investment towards capacity building of community based organizations and government institutions on technical and collaborative approach offers the scope to initiate development of relationship based on mutual trust and cooperation.
- (a) The project objectives and approach is to support initiatives that would have direct and indirect positive impacts on biodiversity conservation and it is not envisaged that there would be any major adverse environmental impacts arising due to project investments. However, while there may be very minimal adverse environmental impacts of individual investments, which are mostly planned at the household level⁶, there could be cumulative adverse impacts within a landscape of all the investments made in that landscape. These impacts are expected to be moderate to low and mitigation measures can be readily designed and applied to contain the adverse impacts. Although broad framework defining project components and activities is more or less firmed up, location specific sub-projects inviting project investments would develop through a fully participatory approach based on widespread stakeholder consultations and would be documented in a Village Conservation and Livelihood Plan (VCLP). Thus the finality of many of the investments would emerge as the project implementation progresses and with new experiences customization of investments may also occur.
- (b) Since most of the activities likely to be supported under the project would be decided later in consultation with relevant stakeholders, the ESA process has nonetheless, considered the nature, scale, and potential environmental impact of the proposed project in the analysis. It has considered potential environmental and social risks and impacts in its area of influence and has suggested measures for preventing, minimizing, mitigating, or compensating for adverse environmental and social impacts and enhancing positive impacts, wherever possible, especially with respect to resource access and sharing in an inclusive and equitable manner. The ESA has suggested preventive measures over mitigatory or compensatory measures, whenever feasible.

⁶ Some interventions and investments would be at the village and community level as well

- (c) The OP4.01 based EA, therefore, provides both preventive and mitigation measures for certain types of activities that are likely to be financed through the project within the selected landscape site. The successful implementation of these mitigation measures would depend on the willingness of the community to participate in the project for biodiversity conservation and improved coordination between the various governmental stakeholder agencies/departments. The mitigation measures presented in Table 6 would also demonstrate possible pathways for mainstreaming conservation objectives in developmental planning and would spell out the methodologies that integrate ecological and socio-economic issues.
- (d) Since village level microplans and PA specific Management Plans have not been developed and revised respectively, only potential impacts are being documents. There could be additional impacts or all impacts may not apply to specific sub-projects finalized for investments. Accordingly, at this stage specific Environmental Management Plans (EMPs) are not being developed and instead a framework approach is being followed. The framework provides an outline and next steps to ensure that sub-project specific mitigation measures or MEP, as required, would be developed at a later stage when there is clarity on the type, nature and scale of investments at the two landscape sites.

Project and Sub-project Activity	Potential Adverse Impacts	Preventive and Mitigation Measures
 Afforestation Tree plantation (afforestation) Silvipasture development Homestead plantations Vegetative shrubs in trenches/ contours 	 Loss of grazing lands due to afforestation programs on grazing lands. Increased risk of forest fires. Changes in the species composition of the area, when exotic fast growing species are used to showcase success resulting in threat to indigenous species. Encouraging continuous dependence on use of firewood due to assured supply. Invasion by exotic species in PAs. Conflicts may arise in accessing resources and issues of ownership claims. Some people may utilize more than others leading to elite capture of resources, as they are made available. Increased burden of costs and management, if exotic species escape the plantations and invade natural communities. Changes in diversity of flora and fauna and the need to periodically update checklists. Chance/accidental introduction of disease causing vectors through the introduction of primary or secondary host plant or animal. Homestead forests may divert attention from natural areas due to higher incentives. 	 selected for afforestation/ plantations. Opt only for border line plantations on pastures. Develop clear guidelines for afforestation and other plantations. Involve local communities in selection of areas for plantations and communicate guidelines to them. Do not undertake afforestation on grazing lands that fall on the routes of nomads/transhumants but only restore degraded pastures. Develop appropriate fire lines before fire season. Avoid dry deciduous species that results in fire prone litter buildup. Choose evergreen species that do not become flammable during summers. Avoid choosing exotic species and select only native species, particularly in buffer zones.

Table 6: Potential adverse impacts and their preventive/mitigation measures arising out of project and sub-project activities

Project Activity	and	Sub-project	Potential Adverse Impacts	P	reventive and Mitigation Measures
				•	community and document them in the microplan through Gram Sabha resolutions. Promote non-conventional sources of fuel, like LPG and electricity, wherever feasible, along with popularization of fuel-saving
				•	devices like pressure-cookers, improved chullahs etc. Particularly encourage use of fuel-saving devices in buffer zones for forest fringe communities of PAs to reduce dependence
				•	on natural resources. Monitor exotic species if introduced and control their spread.
				•	Introduce concept of Reduce, Reuse and Recycle. Encourage conservation of natural
					Encourage conservation of natural resources through participatory management practices and document these in the village microplans.
				•	Involve local users in monitoring of natural resources through an acceptable monitoring mechanism.
				•	Raise awareness through celebration of World Forestry Day, World Environment Day, Van Mahotsava, Water Conservation Day etc involving Panchayats, communities and school children.
				•	

Project and Sub-project Activity	Potential Adverse Impacts	Preventive and Mitigation Measures
 Pastureland improvement Grass plantations Closing of areas Introduction of fodder trees/ plants 	 Risks related to selection of exotic species that could result in biological invasion of nearby natural communities, especially sub alpine and alpine. Loss of forestland by converting them to pastures. Livestock population may increase by assuring enhanced fodder availability, which may be a potential threat to natural areas. Shifting of grazing pressure in other areas after closing selected areas for grazing may speed up the degradation of remaining pastures nearby. Conflict with people when areas are closed for grazing. Stall-feeding practice may decrease. Resource utilization without permission resulting in habitat degradation and social friction. 	 overgrazed and degraded pastures. Develop maps to delineate forestlands (wooded and shrubby areas) to ensure that they are left undisturbed and not converted to pastures. Promote cut and carry methods, stallfeeding, breed improvement and reduction of cattle.

Project and Sub-project Activity	Potential Adverse Impacts	Preventive and Mitigation Measures
 Soil and Water Conservation Gully stabilization Water harvesting structures (village tanks/ponds) Stream bank protection Rainwater storage/reuse Erosion control practices on roadsides due to faulty road building practices Small check dams 	 Infrastructure works may bring localized changes in soil structure, eliminate certain soil biota and may impact soil productivity. Changes/alterations in the surface runoff patterns, possibly increasing runoff. Enhanced water storage could modify flow peaks and affect downstream water availability. Changes in the landscape and topography, which may further alter tertiary drainage line. Failures of check dams. Siltation in water harvesting structures (village tanks/ponds) and exposure of borrow areas. Introduction of exotic fishes in village ponds/tanks/streams posing threats to native fish diversity. Interference in stream flow for land reclamation through stream bank protection and flow regulation. Increased water availability may change cropping pattern leading to increased use of fertilizers, insecticides etc, which may pollute local water sources and stream system. New breeding grounds for mosquitoes and possible increase in waterborne and water 	 excess water near village roads, tanks and large ponds. Ensure strong apron, deep toe wall and sufficient foundations for safety of erosion control structures. Locate structures on stable sites. Spurs or other stream bank protection measures must not cause drainage congestion. Avoid major water harvesting structure near/above habitation. Take proper measures against siltation. Undertake regular participatory monitoring and cleaning of water bodies. Make rehabilitation/planting of borrow areas a part of plan. Select borrow areas preferably in gully beds, not above the submergence area. No earth be taken from down stream sides. Integrate vegetation along spurs to reduce velocity of flow. Workout resource sharing systems along with cost sharing mechanisms with user groups, especially when livelihood activities like fisheries are practices on

Project and Sub-project Activity	Potential Adverse Impacts	Preventive and Mitigation Measures
	 related diseases if village tanks/ponds are not routinely cleaned reducing water quality. Changes in micro-climatic variables – temperature and humidity and localized water logging. Eutrophication/algal growth due to increased nutrient levels in local streams. Use of water resources by influential farmers more than those with small land holdings giving rise to inequity in resource sharing. 	 dams so as to not disturb the natural flow. Ensure that check dams do not alter natural drainage pattern of the landscape. Do not create diversion structure to reduce downstream flow volume.
Arable land development (Agriculture/	• Increased use of fertilizers, pesticides and insecticides leading to pollution of	• Encourage use of bio-fertilizers and organic
Horticulture/ Agroforestry)	streams/rivers.Unsafe storage and use practices of	1 1
 Farm bunding Vegetative field boundaries 	insecticides leading to health hazards.Majority farmers taking up single high value crop over a large area leading to problems	• Promote use of mulch, where useful, for moisture conservation and organic matter buildup.
• On farm fodder production	of surplus.Monoculture of high value crops leading to	• Promote a mix of vegetables, fruits and other profitable farm practices.
Rain-fed crop demonstration	 Monocutate of high value crops leading to deficiencies in soil nutrient status. Loss of agri-biodiversity. 	 Promote diverse crops, including local land races and traditional varieties.
 Promotion of high value crops 	 Depletion of soil fertility due to extensive farming. 	 Develop and maintain marketing tie-ups. Ensure proper awareness and
Introduction of IPM measures	• Expanding agriculture and horticulture (establishment of orchards), which is	F F F F F F F_
Micro irrigation	economically viable, results in increased	11

Project and Sub-project Activity	Potential Adverse Impacts	Preventive and Mitigation Measures
	 number of cases of encroachment on forestlands. Horticultural crops may bring in additional pests and related problems. Increased irrigation requirements leading to exploitation of groundwater and also pumping of water from streams/rivers. Fruit crops may compete with food crops for water, space, sunlight and other inputs. Farmers with large landholdings may benefit more economically than others. Increased soil erosion due to creation of excess irrigation channels. Conflict in water resource utilization, particularly from community tanks/ponds. 	 Ensure that small and marginal farmers are covered in the sub-projects and are given priority over owners of large landholdings. Wherever possible encourage adoption of modern and efficient irrigation technologies. Grassing of minor irrigation channels. Create and document water use
 Animal Husbandry Livestock healthcare Breeding centers Stall feeding Livestock reduction Supplementary livestock feeding Multiple fodder options 	 Increased risk of high incidence grazing/browsing in natural areas. Non-availability or inadequate nutritious fodder may reduce the number of improved cattle and also lead to decline of yield/productivity. Increased incidences of bacterial and parasitic diseases and increase in ticks and lice. Increased chances of spread of diseases by livestock to wild animals in PAs when freely grazing in buffer zones. Lack of cryogenic storage facilities for 	 to adopt IPM approach. Ensure that livestock is disease free in buffer zones, especially freely grazing livestock that may enter PAs. Keep regular records of vaccinations. Promote stall-feeding and hygienic conditions of cattlesheds. Replicate 'Paravet' model of IWDP (Hills II) and ensure proper training of 'paravets'. Simultaneously develop alternate fodder sources on farms and private lands etc.

Project and Sub-project Activity	Potential Adverse Impacts	Preventive and Mitigation Measures
	 preservation of vaccines and pre and postnatal care of animals and associated costs. Post project maintenance of improved cattle. Change in work profile of community for collection of fodder to maintain stallfeeding. Improper collection and storage of heaps of dung. Stall-feeding may increase workload for women due to collection of fodder. Uninformed choices could result in poor gains if primary stakeholders in managing livestock, mostly women (except for nomads) are not consulted. 	 some development of fodder resources. As far as possible develop fodder sources close to villages/on farms so as to reduce the workload, mostly for women, which are the primary stakeholders in respect of livestock management.
• Grazing (increased access to pastures by domesticated cattle)	 Overgrazing could cause reduction in population sizes of rare, vulnerable and endangered species. Increased access to restored pastures could be counterproductive for promoting stall feeding. Grazing pattern and frequency could destroy metapopulations. Grazing practices could enhance chances of weed invasion in absence of competition from native species. Competition for scarce resources between domestic cattle and wild ungulates. 	 been overgrazed and with consultation with communities, close these pastures, only after developing fodder banks. Develop pasture restoration packages that emphasize on reintroducing local biodiversity. Undertake research studies to establish

Project and Sub-project Activity	Potential Adverse Impacts	Preventive and Mitigation Measures
		 Identify rare, vulnerable and endangered species and protect identified areas where such metapopulations are located. Such areas could be closed periodically or some species populations could be attempted for transplantation while restoring degraded pastures. Continuously encourage project beneficiaries to practice stall feeding and ensure that cattle sheds are hygienically
• (Eco) tourism	 Poor existing infrastructure to support ecotourism activities may discourage its acceptance as livelihood option. Poor performance due to low capacity of local communities and inequitable trickling down of benefits. Increased tourism could pose a threat in the long-term to sensitive habitats and wildlife. Increased chances of garbage and solid waste accumulation. Chances of encroachment on PA for creation of civil infrastructure or creating trekking routes and nature trails. 	 maintained. Support only environment friendly infrastructure creation by promoting use of environment friendly materials. Avoid creating new infrastructure close to water bodies, streams, rivers, forest patches etc and follow stringent site selection measures. Wherever feasible promote alternate energy

Project and Sub-project Activity	Potential Adverse Impacts	Preventive and Mitigation Measures
		 development (e.g. vermin-composting). Develop sub-projects only with prior consultation with the local communities. Provide training (hospitality; nature guides; outdoor adventure activities etc) and build capacity of locals for taking up ecotourism. Ensure that the sub-projects are targeted for the landless, poor and vulnerable people of the community. Recognize the PA carrying capacity for supporting ecotourism and operate within those limits. Regulate inflow of tourists by limiting the
		 creation of facilities. Build local capacity for monitoring of impacts from ecotourism. If required, conduct limited Environmental Assessments of individual/cumulative subprojects supporting ecotourism within the landscape. Clearly map PA boundaries and provide maps to all concerned stakeholders to prevent encroachment of natural areas.
• Livelihood developmen (Medicinal and Aromatic Plants)		 Give responsibilities to PRI for recording MAP trade. Build capacity for scientific collection and management of MAP nurseries. Provide training for correct species

Project and Sub-pr Activity	roject	Potential Adverse Impacts	Preventive and Mitigation Measures
		 the nursery. Threat of local extinction of metapopulations of some rare, vulnerable and endangered species important MAP species. 	permits ⁷ prior to regulate trade and restrict
		 Linkages with markets may increase number of locals involved in MAP trading and increase chances of illegal trade. 	MAP and conserve them through resource

⁷ In addition to existing legal framework

Chapter 7: Decision making framework, Environment and Social Screening Criteria and Project Process Frameowork

Decision Making Framework

S. No.	Process Framework	Timeline
1.	Decision making framework	
	The project supports improving relationships between local government institutions, value addition in productions syst collaboration of local people for conservation measures. Th approach that is inclusive, participatory and based on equity and a	ems and improve is will require an
	The project will operate at village, division, district and state implementation and monitoring. A detailed Community Operatio developed. The decisions of the communities at village level wit from project officials and line departments will form the core for and will sequentially include:	ns Manual is being h technical support
(a)	Government Institutional Strengthening	
	The program will initiate with capacity building of all identified partners on project concept and approach, roles and responsibilities, team building, gender sensitization, conflict management, systems developed to ensure transparency, equity and accountability, Environment and Social guidelines, fund flow and accounting and monitoring systems.	First six months of Board Approval.
(b)	Information Dissemination	
	objectives, scope of the project, institutional arrangement, roles and responsibilities of communities and project officials, selection criteria of villages and socio-economic vulnerable households, benefit- sharing arrangement of forest produce, Environment and Social Guidelines for selection of sub-projects, budget envelope, grievance redressal systems (village, division, district and state)	Complete by end of first year
(c)	Local Level Institutional Development	
	Communities to map out various formal and informal institutions at village level and all service providers. Assessments of strengths and weaknesses of various institutions and service providers on transparency, equity and grievance management will be carried out by communities and partner agencies separately to provide the baseline to prepare realistic training program and identify all available resources that can be drawn upon as and when required	Complete by end of 7^{th} month and prepare a training calendar end of 8^{th} month
(d)	Participatory village conservation and livelihood plans and im	
	Multi- disciplinary teams supported by Non-Government Organizations will assist villages to identify inviolate areas and vulnerable households (asset ownership, migration pattern and informal labour employment), formation of user groups (if required) and each group represented by 50% women from the vulnerable section. Two phase planning process will be carried	One year for planning and preparation and implementation throughout the project period

S. No.	Process Framework	Timeline
	out to cover an overall plan for the project period and annual	
	plans	
2.	Overall Plan	
	Each group will carry out PRA exercise and prepare hamlet/ward	
	individual plans will be collated for the project period at village	
	include a tentative budget. The village level plan will be appr majorities of the members of Gram Sabha to addresses two paran	
	equity in terms of their total share from the budget envelo	
	consultative process the community will arrive at a consensu-	
	implementation of the overall plan annually and will be end-	1
	majority of the members of Gram Sabha. Special attention to t	
	ensure informed consent by these groups in compliance with OP 4	
3.	Annual plans	
	will be prepared based on participatory budget plans for each activ	vity indicating share
	of contribution by each member for each activity. This plan	
	sequence of implementation	
(a)	Screening Criteria	
	The multi-disciplinary team will ensure that Environment and	End of 12 th month
	Social Screening guidelines (Format 1 and 2) are followed and	
	livelihood and conservation related activities are well defined. In	
	addition, the plans are do not contravene the existing legal	
	framework that promote communities rights and obligations.	
	The process of annual plans will be carried out after a review of the implementation of the province were by two third mainrity of	
	the implementation of the previous year by two-third majority of the Gram Sabha members. In case of tribal settlements, ensure	
	that proposed activities enjoy informed consent of these groups.	
(b)	Skill Development	
(0)	Different types of training will be imparted to individuals,	9 th month
	groups and others. The resource group and other specialized	onwards
	agencies will provide the necessary training as per the training	
	calendar prepared.	
4.	Settlement of rights	
	The adoption of Scheduled Tribe and Forest Dwellers Act	Initiate in Year II.
	provides an opportunity to address the age old conflict between	Settlement of
	community and parks and Forest Department. Project will	rights and
	support a pilot program to operationalize the Act at each site	updation of land
	which broadly covers (i) land, (ii) forest produce, (iii)	records will be
	community resources that includes grazing and fishing, (iv)	completed for the
	protect, conserve and manage forest resources and (v) community infrastructure. Detailed village level action plans	pilot program during the life of
	will be prepared as per the rules of the Act which will be	the project
	endorsed by district administration and Government Orders will	the project
	be issued by state government.	
5.	Voluntary Access regulation (if needed)	
	The consultative process initiated to identify existing resource	Initiate in mid of
	use constraints and develop understanding on the need to ensure	Year II
	sustainable use of such resources for their own benefit and long	
L	6	

S. No.	Process Framework	Timeline
	term sustainability. The communities will be encouraged to	
	consider the development of regulatory access rules and regimes	
	that would be in their own interests.	
	A multi-sector team will include livelihood experts that will	
	support communities to prepare their regulatory action plans.	
	These plans will also include convergence of project programs	
	and central and state developmental schemes. Implementation of	
	the plan will be within the specified time period incorporated in	
	the plans. There will be participatory monitoring.	
6.	Decision making tool for VCLP: Environmental and Social Sci	reening Criteria
	The environmental and social guidelines would promote the abil	
	to select a package of sub-projects and activities will not only m	
	the negative environmental and social impacts but also enha	ncing the positive
	impacts.	
(a)	Ensure that the sub-projects funded under the project conserve	
	natural resources/biodiversity, address key problem areas (for	
	example grazing), not foreclose options that may emerge at a	
	later stage, be consistent with existing legal, regulatory and	
	policy environment, be technically feasible, not erode	
	customary/traditional rights of the people, including	
	tribals/nomads, be environmentally sustainable and be socially	
	and culturally acceptable (Format 1). If the answer to the	
	questions posed in the screening process below is 'Yes',	Prior to making
	mitigation measures would be required to be put in place. If any	specific
	project activity is likely to negatively impact any sensitive	investments and
	habitat or species, a separate site-specific Environment	implementing
	Management Plan would need to be prepared by the project to	sub-projects
	ensure mitigation measures for containing the impacts.	
(b)	In case the mitigation measures are not feasible, then the sub-	
	project activity would need to be dropped. Subprojects/activities	
	which are selected after screening using Format 1 will be	
	subjected to ESA as per Format 2. This exercise (application of	
	Format 2) will result in inclusion of mitigative measures to	
	reduce or eliminate negative environmental and social impacts	
	of the subprojects/activities.	

Environmental and Social Screening Criteria

Format 1

S. No.	Criterion	Yes	No
0.110	Forestry and related sectors	105	110
1.	Is the sub-project being implemented inside a designated core area of the PA?		
2.	Does the activity involves destruction, exploitation or removal of any wildlife from a PA or		
	destroy or damages the habitat of any wild animal or deprives any wild animal of its habitat		
	within PA?		
3.	Does the sub-project implementation cause large-scale damage to natural habitat or		
	fragment a natural habitat?		
4.	Does the sub-project activity increase the chances of fire incidence in a way that it could		
	damage natural habitat(s) or PA?		
5.	Is the sub-project in violation of existing legal and policy environment (including		
	FCA/WLPA)?		
6.	Does the sub-project entails closing of large areas for grazing leaving little or no balance		
	area for grazing?		
7.	Does the sub-project involve introduction of exotic species that are not agricultural,		
	horticultural or floricultural species?		
8.	Does the activity involve collection, moving and sale of forest produce without a permit		
	from DFO (where required) and without a plan for sustainable extraction?		
9.	Does the activity involve the felling of the 'prohibited trees' without a permit?		
10.	Does the activity involve the cutting of the trees in RF?		
11.	Does the activity involve logging operations or purchase of logging equipment?		
12.	Does the activity involve the installation, erection or operation of a saw mill?		
13.	Does the activity involve making charcoal or cutting or cause to cut trees for the purpose of		
1.4	making charcoal without the previous written permission of the concerned DFO?		
14.	Does the activity have any negative impact on biodiversity of the area (flora and fauna)?		
15.	Does the project activity lead to further proliferation of weeds?		
16.	Does the activity involve the following in Reserve Forest without the written permission of		
	DFO:		
	Set fire, kindle fire or leave any fire burning in such manner as to endanger forests;		
	Kindle, keep or carry any fire except at seasons and conditions specified by the DFO;		
	Trespass, grazing, or allow cattle to trespass in the plantation areas;		
	Felling or cutting any trees or dragging any timber;		
	Fell, girdle, lop, tap or burn any tree or a strip of the bark or leaves from or otherwise		
	damage the same from a RF where people do not have customary rights;		
	Quarry stone, burn lime or charcoal;		
	Hunt, shoot, fish, poison, or set traps or snares; and		
17	Damage, alter or remove any wall, ditch, embankment, fence, hedge or railing? Does the activity involve the use of chemicals, explosives or any other substances, which		
17.			
18.	may cause injury to, or endanger any wildlife in PA or other natural areas?		
10.	Does the activity involve generation of effluents/sewage and its untreated disposal in streams/rivers?		
	Livestock		
19.	Does the activity involve procurement of livestock without immunization of animals		
17.	Does the activity involve procurement of investock without initialization of animals		

S. No.	Criterion	Yes	No
	against communicable diseases?		
20.	Does the activity involve taking for grazing any livestock in PA?		
21.	Would the activity increase the number of unproductive cattle?		
22.	Would the activity discourage raising of fodder plantations to meet the needs of livestock?		
	Soil conservation		
23.	Does the activity involve construction of a dam of 15 m high or more?		
24.	Does the activity have any negative impact on surface water quality and quantity?		
25.	Does the activity adversely impact groundwater quality?		
26.	Does the activity lead to increased siltation of streams?		
27.	Does the activity negatively impact soil quality?		
28.	Does the activity adversely impact agricultural productivity?		
29.	Does the activity promote soil erosion e.g. gully formation?		
30.	Does the activity involve weakening of structural stability?		
31.	Does the activity involve extraction of stones/sand from river bed?		
	Agriculture		
32.	Does the agriculture activity incorporate any other chemical practices other than IPM approaches?		
33.	Does the agriculture activity intend to use banned pesticides, agrochemicals in WHO classes IA, IB and II?		
34.	Does the activity involve manufacture or sale, stocking or exhibiting for sale or distribution of banned insecticide/pesticide?		
35.	Would the activity lead to decline in land productivity?		
36.	Does the activity discourage use of IPM approach?		
37.	Would the activity face marketing problems for the produce?		
57.	Social		
38.	Does the activity have any adverse impacts on the indigenous people/ vulnerable families in terms of displacement?		
39.	Does the activity have any adverse impacts on the health of the people?		
40.	Does the activity deprive vulnerable families in having share in the benefits accrued out of the common property resources?		
41.	Will the implementation of activities displace any of the families concerned?		
42.	Does the activity promote child labour?		
43.	Does the activity promote any conflict among community and other stakeholders in reference to NRM?		
44.	Does the activity restrict participation of women and marginalized groups?		
45.	Does the activity discourage participatory decision making processes?		
46.	Does the activity negatively impacts the existing customary and traditional rights of the people in accessing resources?		
47.	Does the activity limits information sharing (budget outlays/expenditure etc) and control over processes to only a few individuals?		
48.	Does the activity negatively impacts the local cultural values and traditions?		

FORMAT 2

To be filled up by village level institution and facilitated by project field technical team during Step 2 for selecting sub- projects/ activities. Put X for negative impacts and $\sqrt{}$ for positive or no negative impacts.

Sl. No	Project activities	Pe	ossil	ble	env	iro	nme	enta	l im	pact	s										I	Possible social impacts									a	Inter activity impact	Inter area impact	Miti- gative measu	Justi- ficatio n for		
																														input	impilet	res*	decisi on				
		A	В	С	D	F	EF			II								P Q				ſŬ		vv				Z 2 1		Z 2 2 3	Z 3	Z 2 4 5	Z 5				
1	2	3	4	5	6	7	8	9	1 0	1 1	1 2	1 3	1 4	1 5	1 6	1 7	1 8	1 3 9	2 0	2 1	2	2 2 3	2	2 2 4 5	2	2 2		2 2 8 9	}	3 3	3		3 3	34	35	36	37
	Land																																				
	Aable land																																				
	Agriculture																																				
1.	Cultivation of HYVs,																																				
	On-farm cultivation (cash crops /																																				
	vegetables)																																				
2.	Spices and condiments																																				
3.	Medicinal plants																																				
4.	Organic farming																																				
5.	Diversified agriculture																																				
6.	Terrace repairs																																				
7.	Vegetative field boundaries																																				
	Horticulture																																				
8.	Horticultural crops-fruits,																																				
	flowers, aromatic & medicinal																																				
	plants																																				
9.	Homesteads																																				
10.	Essential oils - Geranium, Rose,																																				
	Marigold, Lemon grass, etc.			I		_	_		_		-	-	1		_	1		_	_	_	_	_	_	_		_		_		_		_	_				
11.	Orchard development							_				-	_		_	-						_	_	_		_		_		+			_				
12.	Rejuvenation of old orchards															1																					
	Non-Arable land																																				
13.	Forest																																				
14.	Strengthening Forest																														Τ						
	Committees																																				

SI. No	Project activities	Possible environmental impacts Possible social impacts											Inter activity impact	Inter area impact	Miti- gative measu res*	Justi- ficatio n for decisi on				
15.	Afforestation																			
16.	Bamboo plantation																			
18.	Assisted natural regeneration																			
	Silvi-pasture																			
19.	Plantation of fodder																			
	trees/shrubs/grasses																			
20.	Fodder development																			
21.	Rotational grazing																			
	Livestock & animal																			
	husbandry																			
24.	Breed improvement																			
25.	Stall feeding																			
26.	Nutrition management																			
27.	Disease control & health,																			
	veterinary facilities																			
28.	Stray animal castration																			
	Natural hazards mitigation																			
30.	Small landslides control																			
31.	Drainage line treatment																			
	Income generating activities																			
32.	NTFPs																			
33.	Seed production and nursery																			
	raising																			
34.	Crop processing and																			
	preservation																			
35.	Mushroom cultivation																			
36.	Bee keeping																			
37	Rural credit facilities																			

ID	Environment Impacts	ID	Social Impacts
А	Surface Water (Quality/Quantity)	Р	Loss of Species of Medicinal Importance – ENV
В	Ground Water (Quality/Quantity)	Q	Generation of Solid Waste/ Wastewater - ENV
С	Siltation of Water Bodies	R	Require Chemical Fertilizers/Pesticides – ENV
D	Agricultural Productivity (Grain/Fodder)	S	Loss of (danger of extinction) to the Local Gene Pool (Plants/Crops) - ENV
Е	Soil Quality	Т	Workload (particularly on women)
F	Soil Erosion/Gully Formation	U	Loss of Nutritious Food
G	Soil Moisture	V	Dislocation of People
Н	Instability of Hill Slopes/Landslides		Loss of livelihood
		W	Loss to SC/ST and Other Marginalized Groups, transhumants.
Ι	Air / Noise Pollution		Benefits to the vulnerable
J	Pressure on Surrounding Trees and Vegetation		Legal rights of the people protected
Κ	Forest Fire	Х	Use of Child Labour
			Benefits to the nomads
L	Loss of Biodiversity (Flora/Fauna)	Y	Increase in Insect Pest and Wildlife Attacks
М	Loss of Aquatic Life	Z	Unemployment to Local Labour
Ν	Invasion of Exotic Species	Z1	Damage of Places of Religious/Historical Importance/Monuments
0	Loss of Rare, Threatened & Endangered Species	Z2	Increased Social Conflicts (benefit sharing)
		Z3	Adverse Effect on Human Health
		Z4	Adverse Effect on Cultural/Ethical/Aesthetic Values

Project Phase	Timeframe	Specific Project Activity	Tools Required	Expected Outcomes	Roles, Responsibilities
hase	project	Establishment of landscape level societies and staffing	Meetings, Memorandum of Articles and Association, Societies Registration Act	A registered landscape society as a legal entity	State Government
ling P	l less)	Constituting and staffing of PFT	HRM	Formation of Project Facilitation Teams	Landscape Societies
Pre Planning Phase	One Year (before effectiveness)	Hiring of contractual staff	HRM	Increased technical capacity of landscape societies	-
Pre	One (bef effe	Completion of documents (Safeguards/FM/Procurement/COM)	Documentation	Completed documents	NTCA, Landscape Societies
		Community orientation and mobilization	Stakeholder consultations, brochures, pamphlets, IEC strategy, meetings, orientation workshops Special care in the involvement of Tribal groups to ensure culturally appropriate IEC use.	Willing and ready communities to partner project implementation; beneficiaries awareness regarding reciprocal commitments, Grievance Redress mechanisms etc Prior, Free and informed consultation and decision making support to tribal groups	PFT
		Participatory mapping of conservation values of landscape	Participatory GIS mapping, training, consultative workshops, map publication,	Identification of biodiversity rich areas outside the PA, key dispersal corridors, vulnerable areas	Ecologist, Sociologist, Livelihood Specialist, LBs
Planning Phase	First Project Year	Mapping of community resources, rights and utilization status	Consultations, participatory mapping, information sharing for increased transparency	Improved understanding of natural resources, their distribution and access and use patterns Identification of resources available through State and central Schemes (in particular Tribals/vulnerable groups – including NREGA, BRGF etc.)	Ecologist, Sociologist, Livelihood Specialist, LBs, NGOs
Plan	Firs	Strengthening of local bodies	Training, skill building, workshops, GAAP	Empowered local bodies to take charge of village level project	Landscape Societies, PFT, NGOs

Project Participatory Process Framework

Project Phase	Timeframe	Specific Project Activity	Tools Required	Expected Outcomes	Roles, Responsibilities
			provisions, Grievance Redress System	implementation	
		Defining landscape level conservation management vision and objectives	Decision support framework, stakeholder consultative workshops	Increased understanding of conservation objectives and related tradeoffs	PA Managers, State
		Strengthening conservation management planning in high biodiversity areas	Conservation tools, bioindicators, visitor management, communications, awareness, documentation	Revised management plans, ecosystem based approach, improved facilities, ESMF provisions	Forest Department, Landscape Society, NGO, NTCA
		Categorization of sub-projects as E1, E2 and E3	Workshops ESMF Provisions Apply	List of sub-projects categorized across the two landscapes	NTCA, PA Managers, Ecologists, Sociologists
		Two national level workshops with Ecolo sub-projects into various categories depend			
		Developing sub-project specific mitigation measures and EMP	Workshops ESMF Provisions Apply	Preventive and mitigation measures and EMP	NTCA, PA Managers, Ecologists, Sociologists
		Once the investments and sub-projects has to address the adverse impacts and provisi prepared depending on the category of pro	ons would be designed to enhan		
		Development of village level microplans including conservation and sustainable use livelihood strategies	Consultative workshop, FGD, PRA, customizing GAAP provisions ESMF Provisions Apply	Microplans with proposed livelihood strategies and ESMF provisions developed in transparent and participatory manner with GAAP provisions	PFT, NGOs
		Screening of proposed investment/sub-pro- implementing GAAP provisions in a trans- participatory approaches			
		Implementing the provisions of the	Training workshops, skill	Improved livelihoods, increased	
Implemen tation Phase	Second to sixth project year	village microplans, including livelihood activities	building, actual investments, livelihood strategies, M&E for GAAP provisions	incomes, participatory conservation outcomes, sustainable use of local resources, NTFPs etc,	LBs, PFT, Landscape Societies

Project Phase	Timeframe	Specific Project Activity	Tools Required	Expected Outcomes	Roles, Responsibilities
			ESMF provisions, safeguards monitoring	undertaking community level initiatives for livelihoods and conservation	
		PFT and Ecologists/Sociologists would c would also undertake participatory mon conservation outcomes			
		Implementing the revised management plans	Management plans, digitized maps, social plans, habitat improvement ESMF provisions Apply	Rationalization of park boundaries, better conservation planning, improved habitats and biodiversity	PA Managers, State Forest Department
		Measures to enhance positive environme adverse impacts would be ensured; PFT an participatory monitoring of selected indica	nd contractual specialists (enviro		
		Third Party Mid-Term Review Mid-Term Stage Independent Sta	akeholder Satisfaction Su	ırvey	
		Integrating biodiversity conservation in production areas	Studies, small grants support, dialogue, MoU	Framework for cooperation in buffer areas, better and organized livelihoods in NTFP, sustainable timber, agriculture, fishing, grazing etc	Landscape Societies, State Government
		Mainstreaming biodiversity conservation in regional development	Consensus building, stakeholder cooperation, ecosystem valuations, dialogue, meetings, workshops, studies	Clearer understanding of role of ecosystem goods and services in regional development	Departments/Agencies, State Forest Department
		Improving participatory conservation and livelihood outcomes	Community decision making, PRA, microplan implementation, participatory monitoring ESMF Provisions Apply	Socio-economic mapping, rights and resource dependencies, settlement of rights,	PFT, NGO, LBs, Landscape Societies

Project Phase	Timeframe	Specific Project Activity	Tools Required	Expected Outcomes	Roles, Responsibilities
		Preventive and mitigation measures, as participatory monitoring involving relevan			
		Valuation of Ecosystem Services in Conservation Landscapes	Stakeholder consultations, special studies	Valuation of ecosystem services, methodological framework for assessing ecosystem values	Landscape Societies
		Capacity building and learning from demonstration landscapes	Cross visits (national), national level knowledge and information sharing workshops	Better PA management capacity at the NTCA, landscape and PA level	NTCA, PA Managers, Landscape Society, PFT, Project Beneficiaries
		Support to knowledge centers	Awareness, documentation, training, capacity building, workshops, cross-visits	Learning centers to improve participatory conservation activities, disseminate knowledge and lessons, training material, field guides	NTCA, Landscape Societies
		Documentation and dissemination of practices in participatory conservations and extension of learning from national and international experiences	Documentation, website, publications, cross visits, participation in national and international events on conservation	Enhanced learning and dissemination of best practices	NTCA, Landscape Societies, NGOs, PA Managers
		Enhancing knowledge for improved understanding of policy and legal issues	Special studies, workshops,	Policy guidance notes	Landscape Societies, NTCA, PA Managers
		National Level Capacity Building for Promotion of Conservation Approaches	Participation in national and international seminars, workshops, cross tours, training, use of new technology	NTCA capacity development for replicating successful landscape conservation approaches in at least one additional landscape	NTCA
		Scaling Up of Conservation Approaches in Additional landscapes Sites	Workshops, training, livelihood strategies, GIS mapping, management plans	Successful replications of livelihood and conservation approaches at landscape level	NTCA
		Improving Coordination and Cost Effectiveness of Promotion of Landscape Conservation Approaches	M&E, workshops, dialogue and interdepartmental meetings	Capacity enhancement of MOEF and State Forest Departments, increased cooperation between various line departments and agencies within the landscape	MOEF, State Government Departments

Pre Planning Phase
Planning Phase
Implementation Phase
Component 1 activities
Component 2 activities
Component 3 activities
ESMF Provisions would apply

Negative list of projects

Subprojects with any of the attributes listed below will be ineligible for support under the proposed project.

Attributes of Ineligible Subprojects

- Any project activity with the potential for significant degradation of critical natural habitats, including, but not limited to, any activity within declared Forest Reserves, Wildlife Reserves, National Parks and Sanctuaries and Community Conservation Areas.
- Any project that is not consistent with Indian Forest Act and Wildlife Protection Act.
- Any project with the potential for significant damages to natural habitats.
- Any activity that has a significant potential of causing forest fires.
- Amy project or activity involving the procurement of pesticides not allowable under Bank guidelines.
- Any activity that significantly affects the traditional and customary rights of the tribal and transhumant population.
- Any large water harvesting structures or dams exceeding the height of 15 meters.
- Any project activity that leads to large-scale soil erosion and siltation.
- Any activity that promotes or involves incidence of child labor.

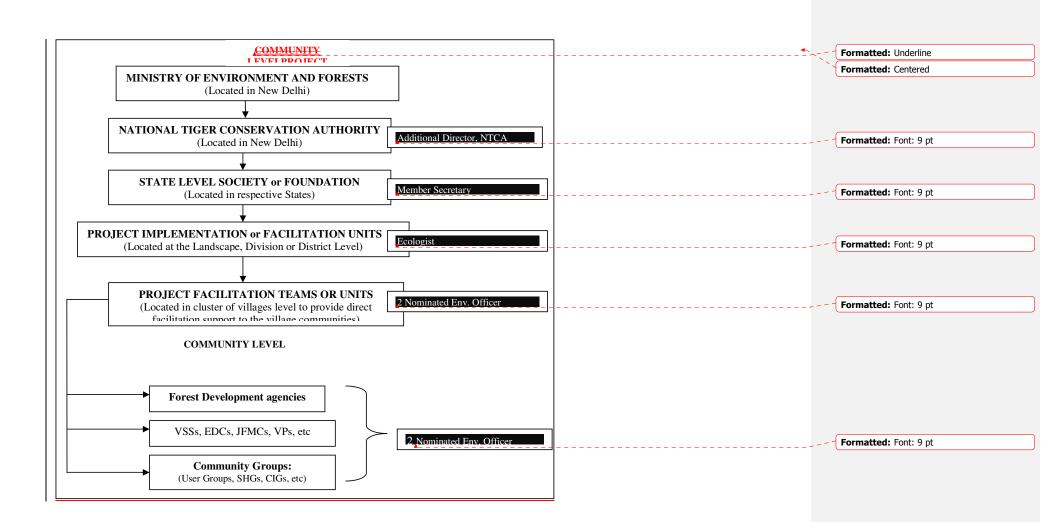
Comment [A1]: Should this be part of the criteria?

Chapter 8: Institutional Arrangement

- Landscape approach requires coordinated support from various government institutions functioning in the area which goes beyond the
 responsibility of a single agency i.e. Wildlife Department. Foreseeing the needs of landscape management and recommendations of
 Tiger Task Force, GoI established the National Tiger Conservation Authority (NTCA). The state governments have proposed to either
 form autonomous Foundations or Societies for project management. Institutions both at National and State level will be responsible for
 their respective roles which is accountable vertically and horizontally to the society at large. However, services of skilled staff are a prerequisite for quality and sustained services.
- (a) National level Broadly speaking the NTCA will play the role of a facilitator. This will require policy development which has national implications, disburse project funds and funds for relocation, coordinate learning, disseminate information on good practices through the communication unit and monitor and evaluate. While the selected sites for implementing the project are non-tiger reserves, it is expected that the learning from these approaches and the tools developed under the project would be useful at other sites, including the designated tiger reserves.
- (b) State Level State level institutional framework differs and reflects the requirements of each site. However, there are some common features at state level and consists of (i) institutional cell responsible for training program and compliance of Bank's safeguard policies; (ii) communication unit will implement the strategy for continuous engagement with all stakeholders, disseminate information on site specific lessons learnt, prepare the IEC material, document good practices using electronic and print material, facilitate workshops, etc. (iii) Planning and Policy development will work towards bringing consistency across policies and legal framework applicable to the site, prepare annual plans, budgetary arrangements, (iv) Monitoring and evaluation will promote participatory monitoring and learning, carry out concurrent monitoring, collate the baseline information, mid term and term evaluations. Multi-sectoral teams at division/district level will support the village level planning. Non-government organizations will function as implementing partners at the field. The District Administration will carry out regular review of the program.
- (c) Grievance Redressal A system to address grievances at village, district/division, state and national will be developed for immediate grievances (See Community and Operational Manual for details).
- (d) Independent visits and reporting by Journalists through electronic and print media will be facilitated
- (e) Since the implementing authorities (national, state and site level) has limited legal or technical capacity to regularly review project investments and their associated impacts, environmental monitoring, inspections and audits, or management of mitigatory measures, the ESA has suggested specific components to strengthen that capacity that are detailed below in implementation arrangements and later in the chapter on monitoring and evaluation.

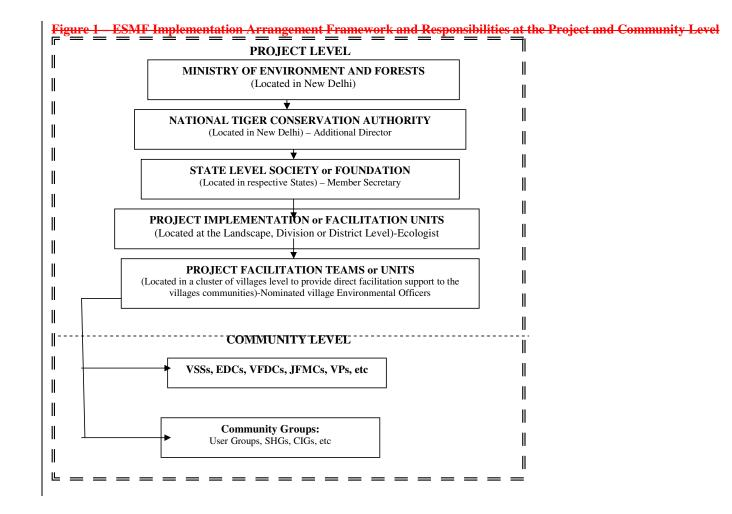
Formatted: Font color: Auto

Figure 1 – ESMA Implementation Arrangement Framework and Responsibilities at the Project and Community Level.



÷

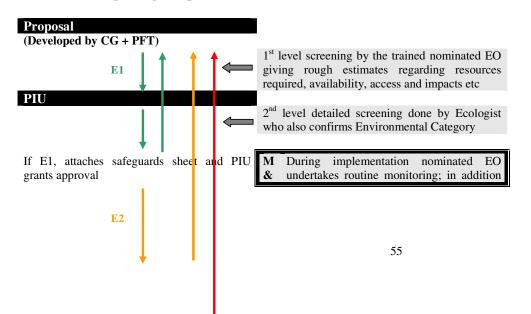
53



Environmental Categorization of Livelihood Activities

E1	Subprojects with minimal adverse environmental impacts and standard safeguards and/or
	pre-identified mitigation measures are sufficient to address impacts; requires routine
	monitoring by Nominated EO at Community Level; in addition PFT monitors 50% of E1
	projects selected randomly for compliance with safeguards sheet
E2	Subprojects with moderate adverse environmental impacts and other than standard
	safeguards and/or pre-identified mitigation measures, some additional site-specific
	measures are required to address impacts; requires regular monitoring by PFT; in addition
	PIU reviews compliance status of 50% randomly selected projects
E3	Subprojects with substantial adverse environmental impacts; these would require a Rapid
	EIA and along with standard safeguards and/or pre-identified mitigation measures,
	additional site-specific measures, as recommended by the REIA would be required to
	address impacts; all subprojects (100%) requires complete monitoring by PFT and PIU and
	reported to Society; in addition NTCA reviews all E3 subprojects annually

Flowchart Depicting Proposed Process for ESMF



E PFT monitors 50% of E1 projects selected randomly for compliance with safeguards sheet

Society		
If E2, attaches safeguards sheet and recommends other site-specific measures and forwards to Society for review and approval (Society may add/ modify mitigation measures)	M &	During implementation PFT undertakes regular monitoring; in addition PIU reviews compliance status of 50% randomly selected projects
E3		
NTCA		
If E3, proposal reaches NTCA, which contracts a consultant for a Rapid EIA based on which approval is granted or proposal is rejected; when approved would usually come with additional safeguards and mitigation measures	M Sr	All subprojects (100%) requires complete monitoring by PFT and PIU and reported to Society; in addition NTCA reviews all E3 subprojects annually

Table 7 provides the State, Landscape and below level project governance structure and implementation arrangements.

S. No.	States	Landscape	Registered under	Named as	Governing Body – Chairperson/	Executive Committee – Chairperson/	Divisional/District Level Co-ordination and Implementation	Other Intermediate Level	Community Level Arrangements	
1		L'al D		TI DODUD	President	President	Arrangements	Arrangements	VDG EDG EDG	_
	Gujurat	Little Rann of Kutch	Societies Act,	The BCRLIP Society	Minister for Forest	Principle Chief Conservator of Forest – Wildlife	Project Officer – DCF, Wildlife & Sanctuary	NGOs and other service providers	VDC, EDC, FPC, BMCimplement ation through User Groups, CIGs, Producer Companies etc.,	Comment [A2]: Please confirm name
2	Uttarakhand	Askote	Societies Act,	The BCRLIP Society	Minister of Forest	Conservator Wildlife Circle – Almora	Two project management units located at Dharchulla & Munsiari	??	Van Panchyats	Comment [A3]: Please confirm name

 Table 7: Proposed State wise landscape and below level project governance structure and implementation arrangements:

Chapter 9: Monitoring and Evaluation

1. A comprehensive monitoring strategy for environment and social development outcomes is being developed. This will be linked to the overall project monitoring and evaluation systems for project development objectives. More specifically the environment and social monitoring strategy will address institutional maturity in relation to participation, inclusiveness, transparency and equity; cause and effect of investments on livelihood that is based on conservation outcomes and environment and social safeguard framework. Monitoring by community and third party and thematic research will be parallel activities with mechanism for continuous feedbacks for learning and integrating with the training plan.

The monitoring framework would cover the indicators tools, samples, roles and responsibilities and mechanism for feedback. The broad questions which will need to be addressed are:

S. No.	Objective	Indicators		
1.	Participation	 Two adult members from every household in the village are members of village level institution Growth of membership Attendance in meetings Quality of leadership Sharing of roles and responsibilities Selection of Executive Committee and representation of members representing user groups Conflict resolution mechanism Documentation of prior, free, informed support by tribal groups 		
2.	Inclusiveness	 Women members Representation of women in the Executive Committee Representation of landless Representation of SC and STs 		
3.	Ownership	 Maintenance of accounts. Contribution pattern Voluntary contribution Penalties on defaulter, Benefit charges Developed rules and regulation for management of transaction i.e. cost of investment and contribution for benefits. 		
4.	Transparency	 Information Sharing with members Access to VCLP Information of roles and responsibilities of Executive Committee and bye-laws. Social audit for financial tracking in relation to assets created 		
5.	Capacity Building	 User Groups have undergone minimum X trainings Executive committee (especially the representatives of user groups) have undergone minimum X trainings 		

(a) Institutional maturity index

(b) Livelihood with conservation outcomes

S. No.	Objective	Indicator
1.	Increased number of activities that are based on a sustainable framework	 Increased number of beneficiaries taking up livelihood activities with conservation outcomes; for example, setting up of medicinal plant nurseries People forming groups to ensure sustainable extraction of natural resources
2.	Increased incomes coupled with sustainable use of natural resources and improvement in habitat quality	 Number of beneficiaries taking up stall feeding and reducing scrub cattle Linking employment generation under NREGA with habitat improvement activities, such as restoration of degraded pastures and grazing lands, development of fodder banks on community lands, drainage line treatment etc
3.	Better return of investments	 Increased access to nearby markets by developing market linkages and incorporating principles of supply chain management Development of new markets for which skills and input resources are available but linkages missing Promoting value addition of natural products instead of trading in natural resource based raw materials
4.	Capacity Building	 At least X number of beneficiaries trained in new livelihood activities, such as, ecotourism, nature guide, adventure activities, horticulture practices etc Stakeholders trained in accounting, business practices for small enterprises and for federating to negotiate for a better market price

(c) Social safeguards

S. No.	Objective	Indicator
1.	Conflict Management	 Legal awareness of rights and responsibilities Endorsement of action plan by community to implement the provisions of Schedule Tribe and Forest dwellers Act
2.	Equitable benefit sharing arrangement of NTFP and other resources.	
3.	Relocation and resettlement	 Endorsement of inviolate areas by communities Community demand driven relocation Community managed relocation and rehabilitation

(d) Environment safeguards

S. No.	Objective	Indicator
1.	Reduction in adverse	Reduction in scrub cattle
	impacts on PA	Increase in stall feeding
		Reduction in firewood collection
		Area brought under afforestation/fodder bank
2.	Biodiversity	• Changes in sighting and abundance of rare, vulnerable and
	conservation	endangered species
		Number of medicinal plant nurseries set up
		Reduction in incidences of poaching
		Increase in population sizes of endangered/MAP species
		Area of degraded habitats restored
		Change in vegetation cover
3.	Sustainable use of	• Establishment of user groups for conservation and sustainable
	natural resources	outcomes
		Plan for sustainable extraction and use of natural resources

Chapter 10: Budget

Components	Budget in US \$
Institutional Development - 2 Sites	250,000
Communications - 2 sites	300,000
Legal Awareness	50,000
Piloting Action Plan under Scheduled Caste and Forest Dwellers Act	250,000
Training of Site Staff in Safeguards	100,000
Environment/Social Specialists center and sites	400,000
Specific Studies related to Environment/Social Impact	200,000
Total	1,550,000
These costs are already integrated into the project budget and not sho	wn separately.